

Colloidal Borescope

Geotech Colloidal Borescope

The Geotech Colloidal Borescope accurately measures groundwater velocity and direction in real-time. Using proprietary technology, the Colloidal Borescope incorporates a down-well sensor set to depth-specific intervals and a live-view AquaLITE software that captures and records thousands of data points per minute yielding statistically assured preferential flow data.

BENEFITS

- Observes flow at a pore scale for measuring velocities ranging from 0 to 30 mm/sec
- Generate flow and velocity models using existing wells avoiding added costs associated with installing additional wells or piezometers
- · Identify flow direction and velocity in real-time
- Capture statistical summary report that includes well number, date, vector analysis and more

APPLICATIONS

- · Assessing groundwater capture zones
- · Planning locations for monitoring recovery wells, and injection wells
- · Accurately calibrating groundwater models
- · Excellent alternative to slug tests and pump tests
- Tidal influences
- Industrial hydrology
- · Gathering evidence for groundwater contamination litigations
- · Evaluate "cross-hole" hydraulic connections



CALL GEOTECH TODAY

(800) 833-7958

Geotech Environmental Equipment, Inc. 2650 East 40th Avenue • Denver, Colorado 80205

(303) 320-4764 • FAX (303) 322-7242

email: sales@geotechenv.com · website: www.geotechenv.com





(305m).

Colloidal Borescope

Geotech Colloidal Borescope

COLLOIDAL BORESCOPE SYSTEM INCLUDES:

- Borescope Probe fully integrated colloidal view video microscope with magneto-resistive digital compass enclosed in a protective 300 series stainless steel housing.
- Bulkhead Down Well Cable reinforced composite video underwater camera cable incorporating Kevlar longitudinal strain relief and polyurethane outer jacketing.
 Down well cable lengths are available from 100' (30m) to 1000'
- Geotech Portable Reel transporting and storing the down well cable and Borescope probe.
- Camera Control Unit featuring camera and lighting power supplies, serial data connection for digital compass via USB, and transmission of live down well video using a 54mm express card.
- Extension Cable connects camera control unit to the portable hand reel, used with systems that include 200 feet or more of down well cable.
- AquaLITE Software allows user to live-view water flow direction, velocity or combined graphs, and statistical summary reporting.
 AquaLITE also features fully configurable video signal quality, ground water quality, and other aquifer characteristics.
- Operation Manual detailing full instructions on how to operate the instrument.

OPTIONAL ACCESSORIES INCLUDE:

- Laptop with 54mm express card and USB ports
- Centering Device for Borescope

SPECIFICATIONS

Applications 3" (7.6 cm) or larger well diameter

Maximum Operating Depth

& Submergence 1000' (305 m)

AC Power Requirements* 90-240V AC, 47 to 63 Hz. 7 Watts

Service requirement <1 amp

DC Power Requirements* 10 to 16V DC @ <1 amp

Probe Size 21.25" L x 2.5" OD (54 cm L x 6.4cm OD)

Probe Weight 9.8 lbs. (4.5 kg)

Probe Housing Material 300 series stainless steel

Window Material Sapphire

Camera Control Unit Size 3.98" W x 7.89" L x 3.16" H (10 cm W x 20 cm L x 8 cm H)

Camera Control Unit Weight 2 lbs. (.9 kg)

Cable Size .375" OD (.95 cm) Customer specified length from 100'

to 1000' (30.5 m to 305 m)

Cable Jacket Material Urethane (composite cable material ROHS compliant)

Electrical Component Material Non-ROHS compliant (dispose of properly)

Operating Temperature Range 14°F -113°F (-10°C to 45°C)

Camera Field of View 2.5 mm x 2 mm

Depth of Focus .2 mm
Minimum Groundwater Velocity 0 mm/s
Maximum Groundwater Velocity 30 mm/s

Minimum Particle Size 10μm

Maximum Particle Size Within camera field of view

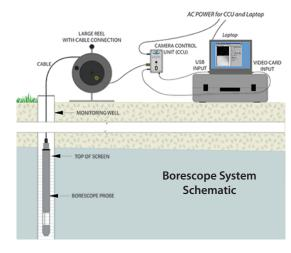
Heading Accuracy 1.0°RMS typical

Heading Resolution Output Data 0.1° Heading Hysteresis Output Data (1s) $\pm 0.3^{\circ}$

Cable Lift Capacity 426 pounds (193 kg)

Compass Resolution 1° Compass Accuracy $\pm 1^{\circ}$

*Not including laptop or PC



Geotech Environmental Equipment, Inc.

2650 East 40th Avenue • Denver, Colorado 80205 (303) 320-4764 • FAX (303) 322-7242

email: sales@geotechenv.com · website: www.geotechenv.com





Colloidal Borescope

Geotech Colloidal Borescope

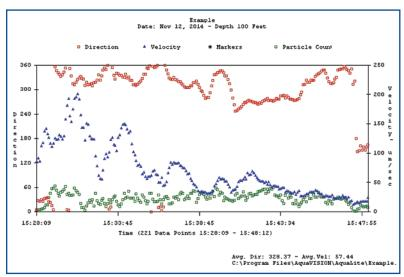
AQUALITE SOFTWARE

The Colloidal Borescope System powered by AquaLITE enables environmental scientists to fully understand the complexity of site hydrology. The Colloidal Borescope can measure groundwater direction and velocity in real-time at depth specific intervals.

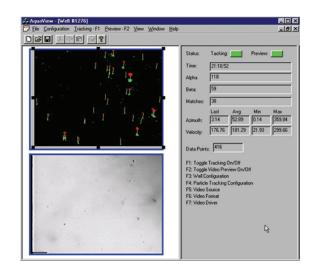
Geotech's AquaLITE software allows the user to view both the live video signal from the borescope and a symbolic representation of particle movements at the same time. The software is fully configurable, to allow for changes in video signal quality, groundwater clarity, and other aquifer characteristics.

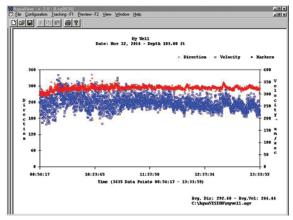
The software also allows the user to view the sampled data in directional, velocity or combined graphs, all in real-time. The graphs are fully customizable. The graph images, as well as the sampled data can be exported for use in other applications and/or presentations.

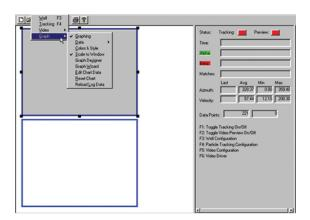
The software offers a statistical summary report for the user and includes well number, date and data information, general statistical analysis, and a vector analysis. The summary report may be exported for use other applications and/or presentations.



Example of graph, showing velocity, direction, and particle count







CALL GEOTECH TODAY

(800) 833-7958

Geotech Environmental Equipment, Inc.

2650 East 40th Avenue • Denver, Colorado 80205 (303) 320-4764 • FAX (303) 322-7242

email: sales@geotechenv.com · website: www.geotechenv.com